

**Subject Land** 

Address:

336 Manningham Road DONCASTER VIC, 3108

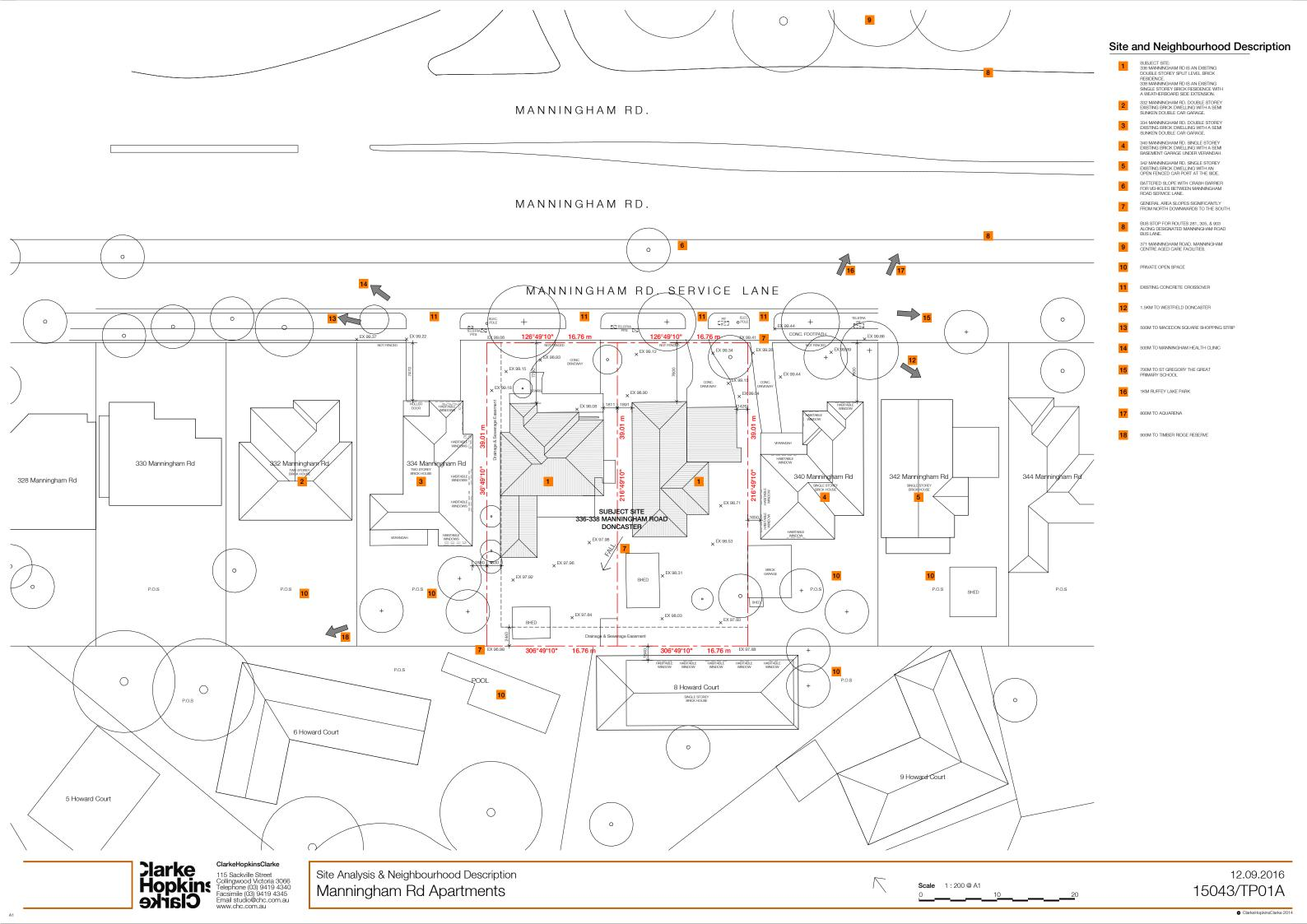
Whilst all care has been taken in the preparation of this cadastral base map, Manningham and the State of Victoria accepts no responsibility for the accuracy of any information shown. Users should rely on their own enquiries in order to validate information shown on this map. This information is for Demonstration only.





20/01/2017 9:00 AM

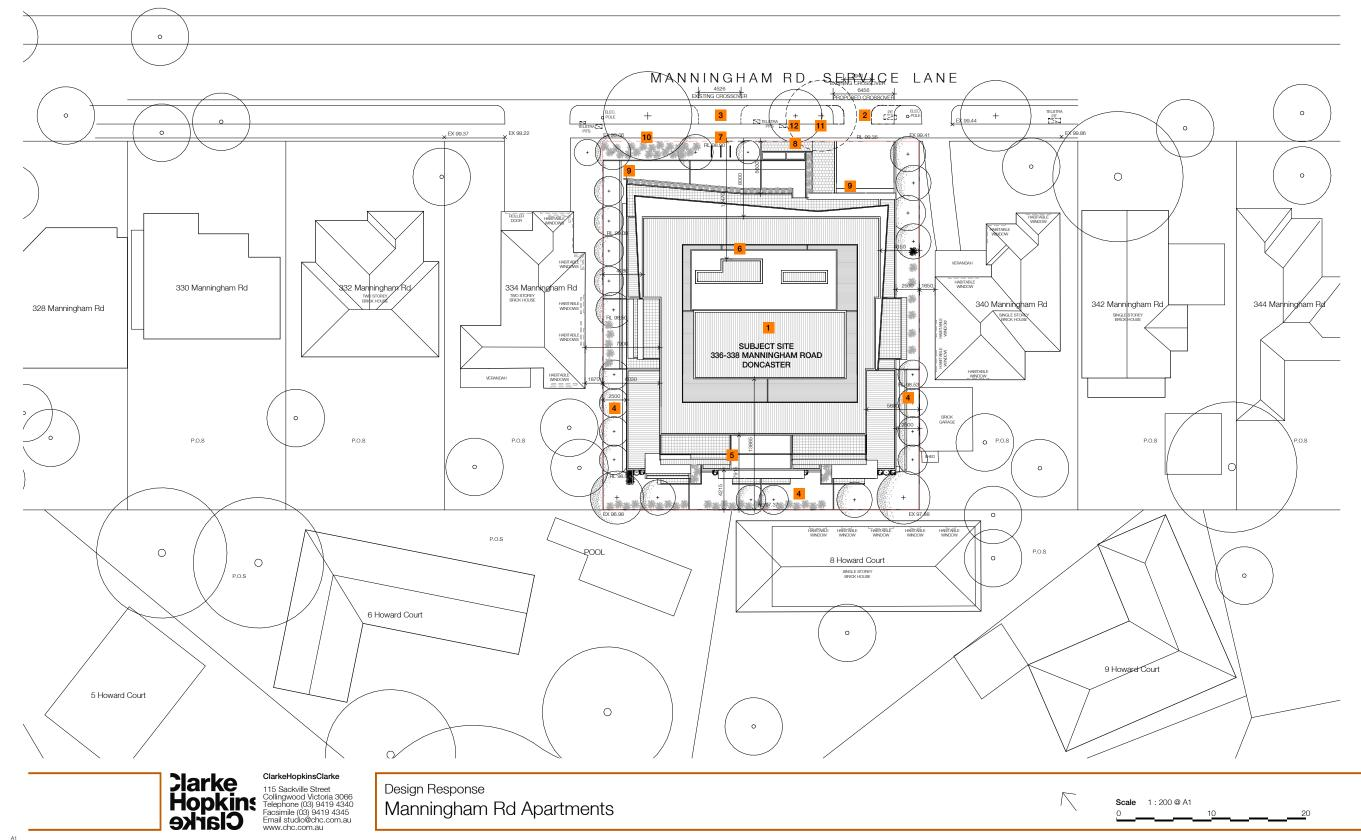




# 0

#### MANNINGHAM RD.

#### MANNINGHAM RD.



## Design Response

- PROPOSED CONCRETE CROSSOVER TO SUBJECT SITE. EXISTING CROSSOVER TO BE WIDENED TO WIDTH OF RAMP.
- REDUNDANT CROSSOVER REMOVED, AND NATURE STRIP, KERB & CHANNEL REINSTATED.

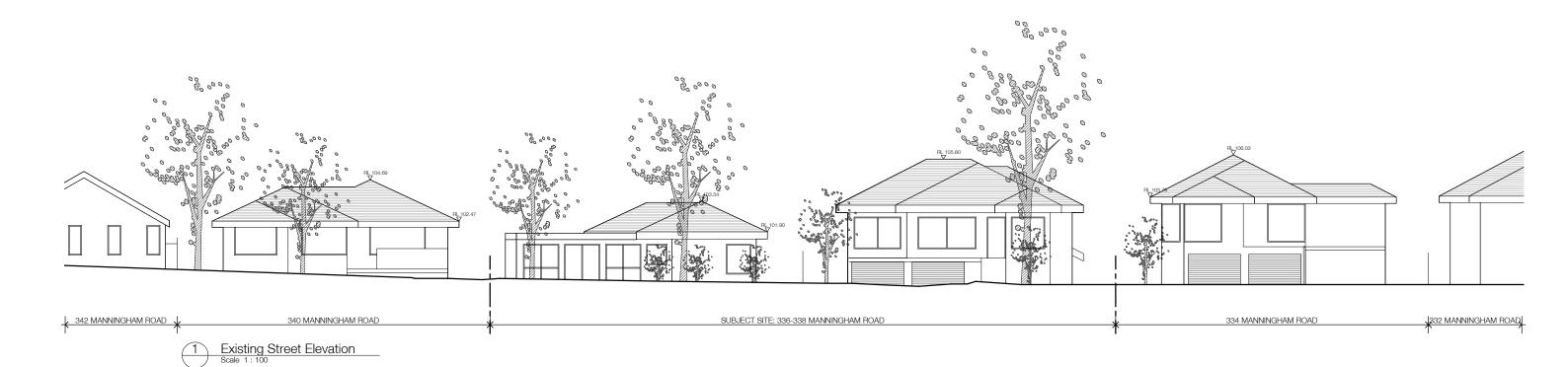
EXTENSIVE LANDSCAPE TO SOFTEN BOUNDARY INTERFACES.

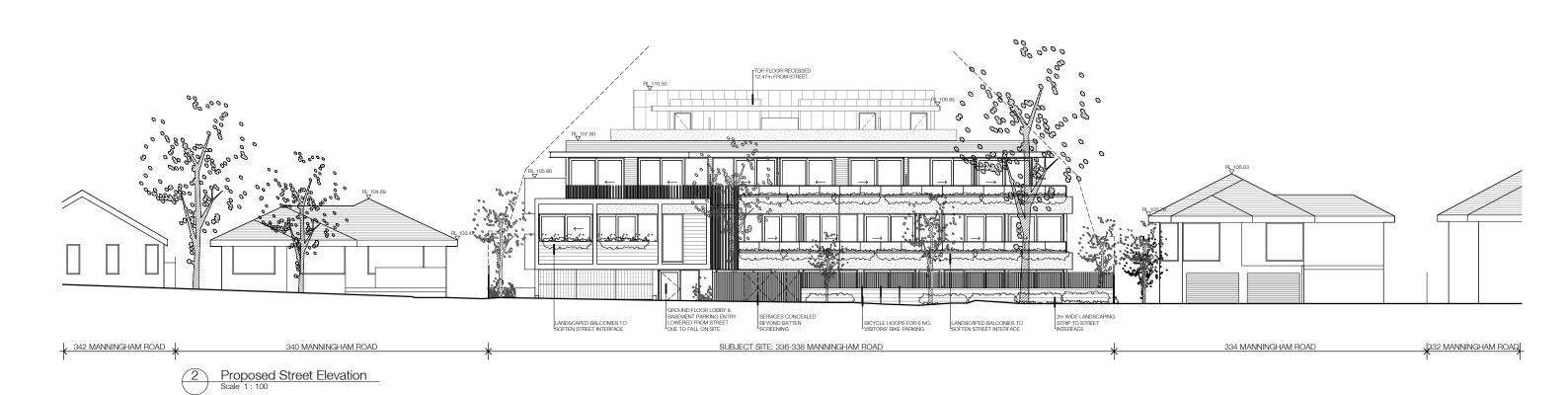
- INTEGRATED SERVICES CUPBOARDS.

- PROPOSED NEW STREET TREE

12.09.2016 15043/TP02A

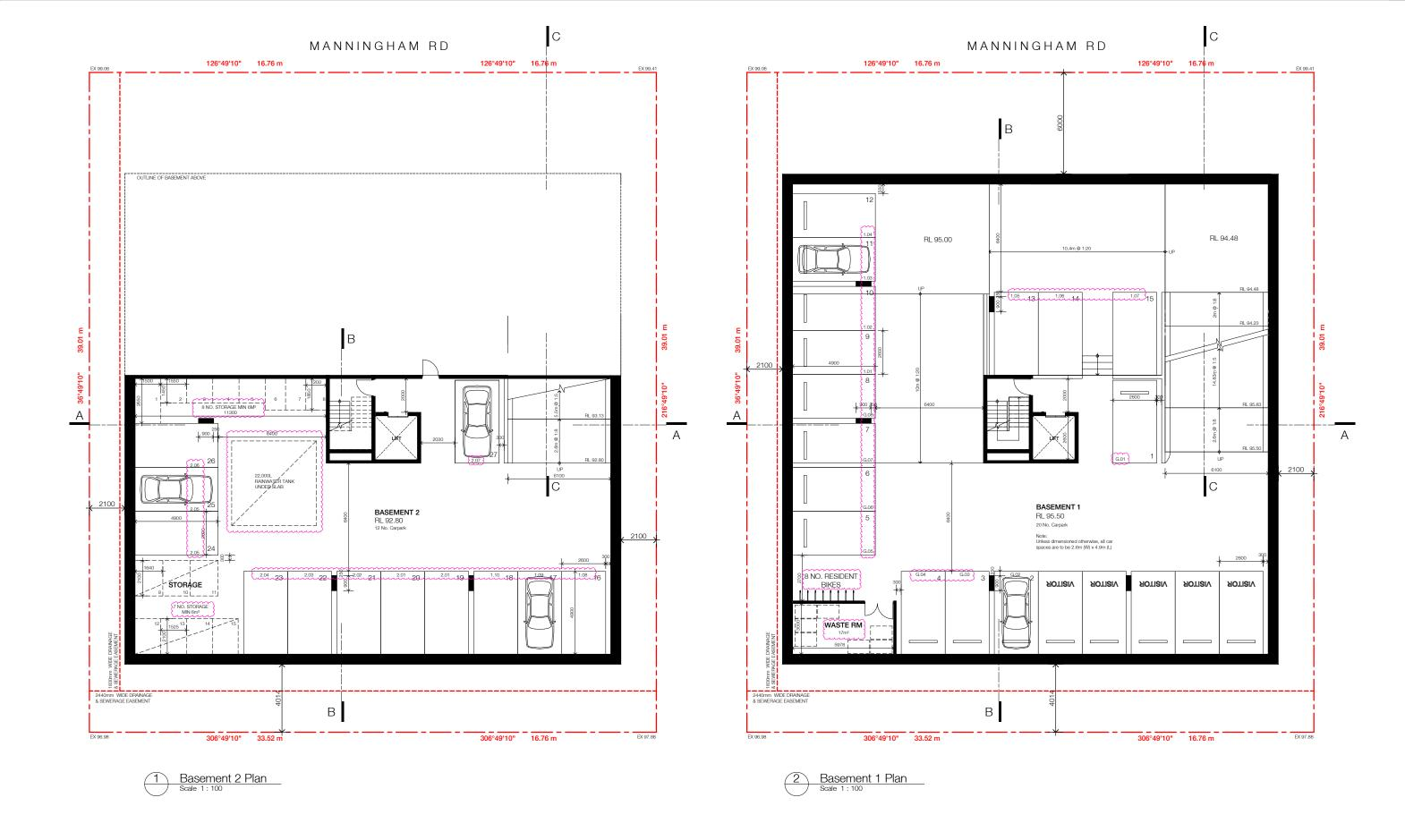
Scale 1:200@A1







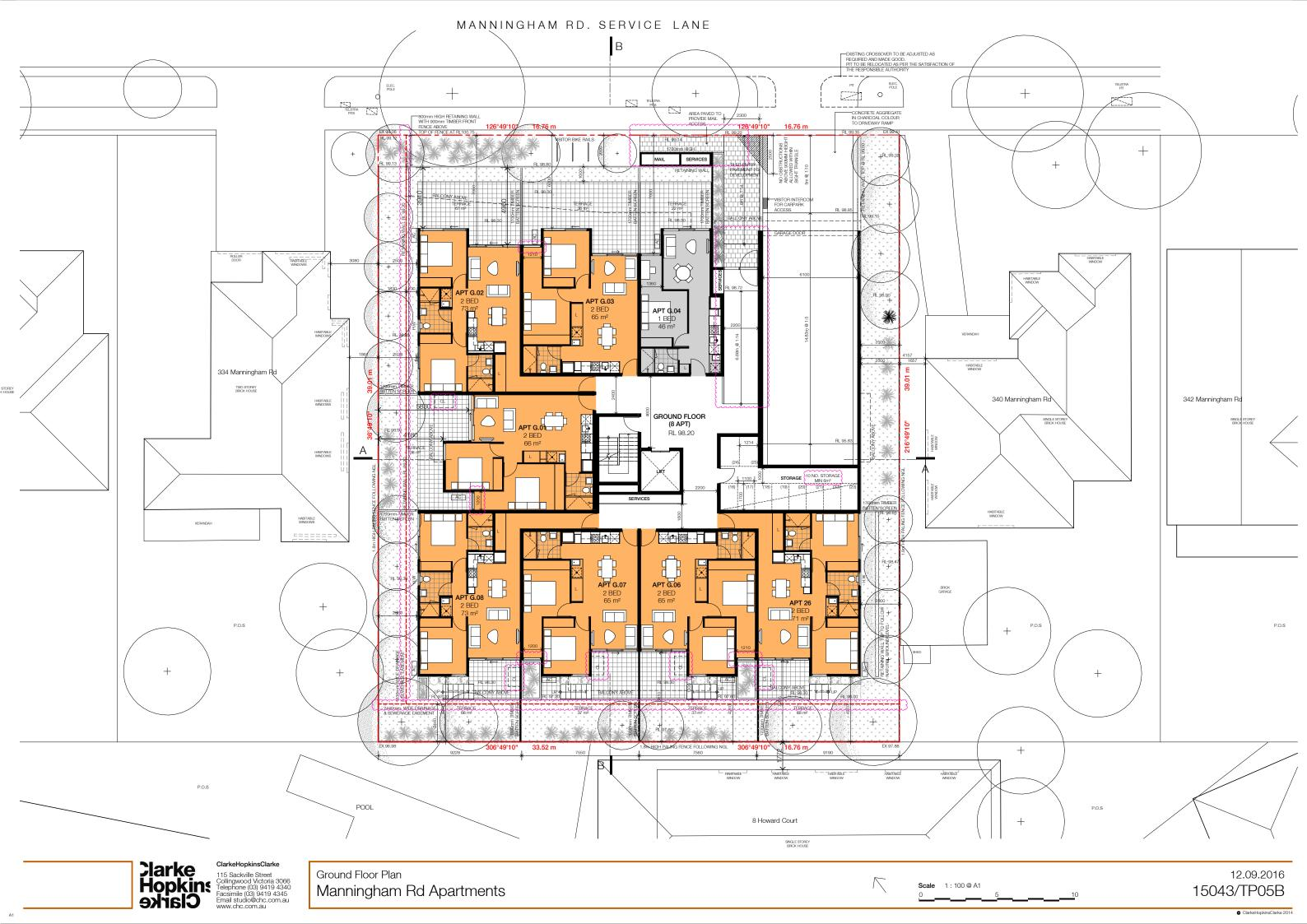
12.09.2016

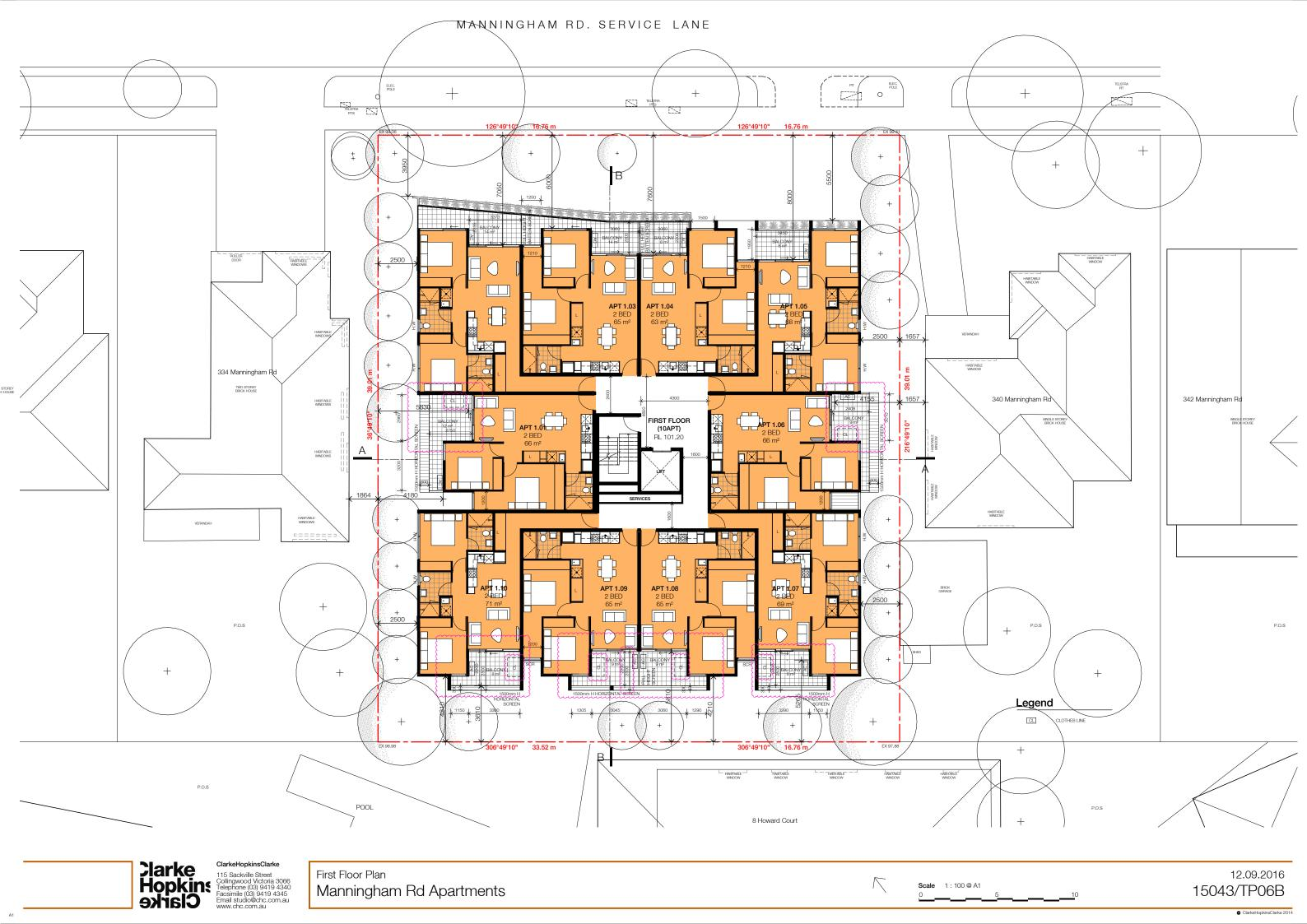


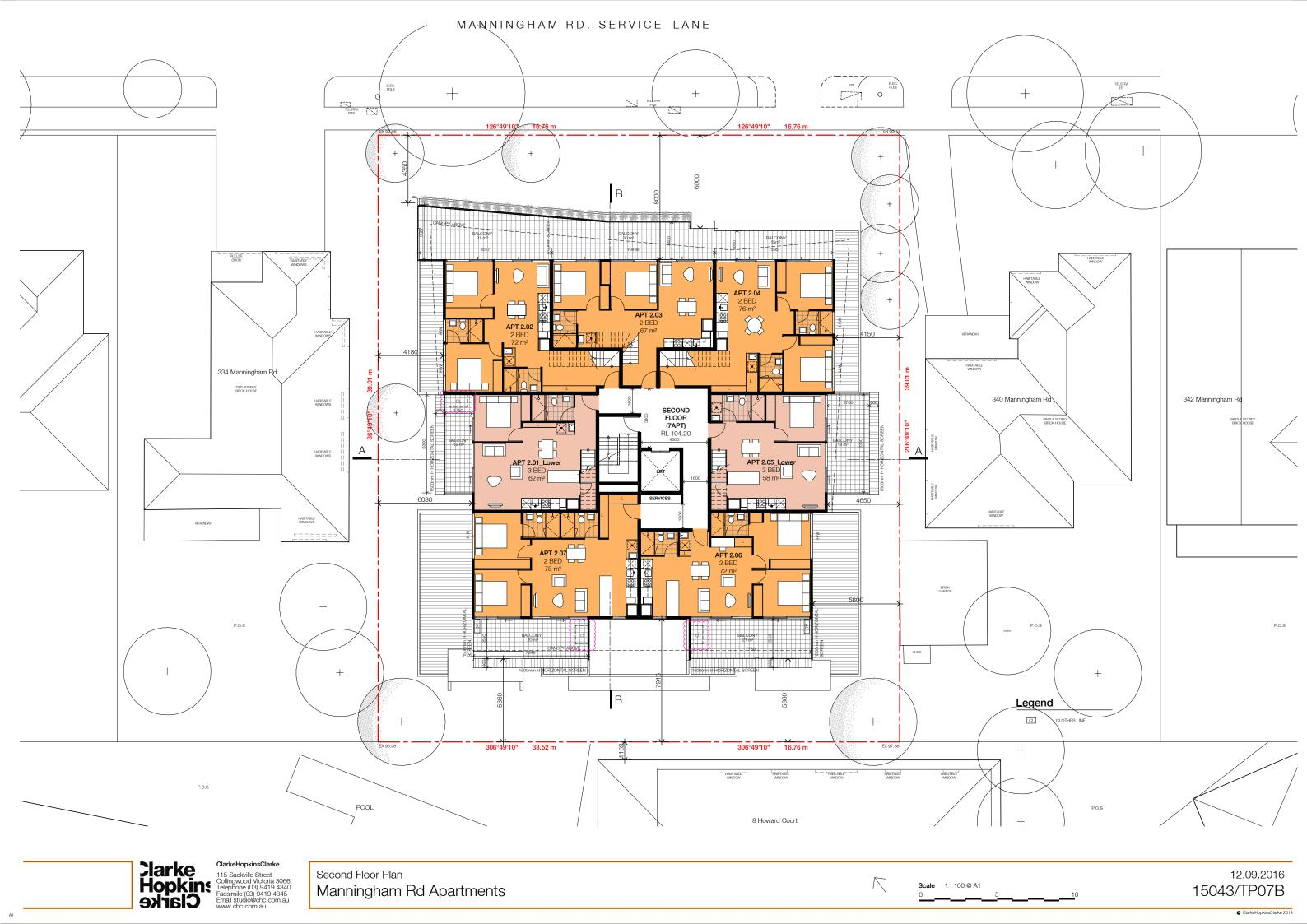
ClarkeHopkinsClarke
115 Sackville Street
Collingwood Victoria 3066
Telephone (03) 9419 4340
Tele

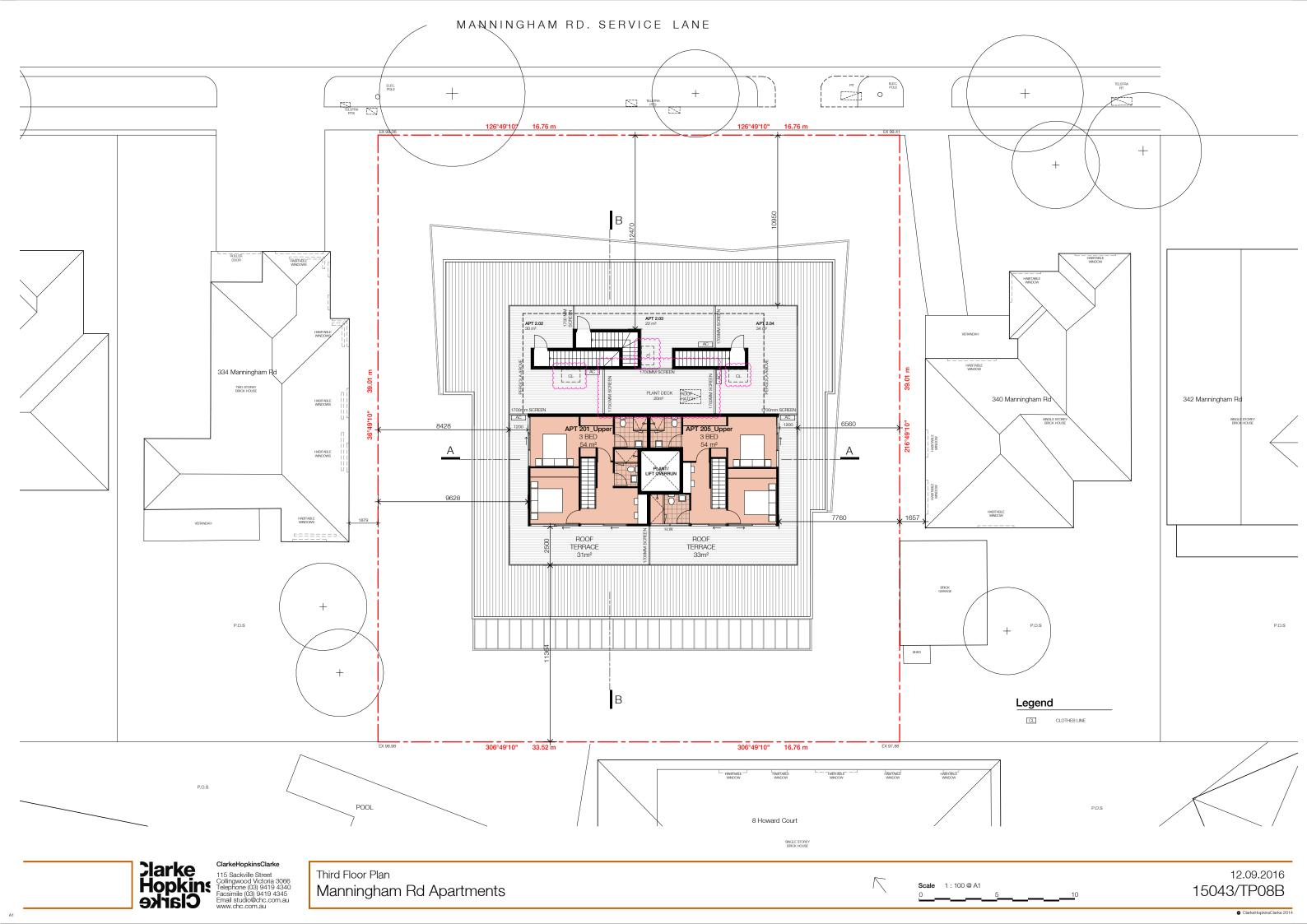
Basement Plans Manningham Rd Apartments Scale 1:100@A1

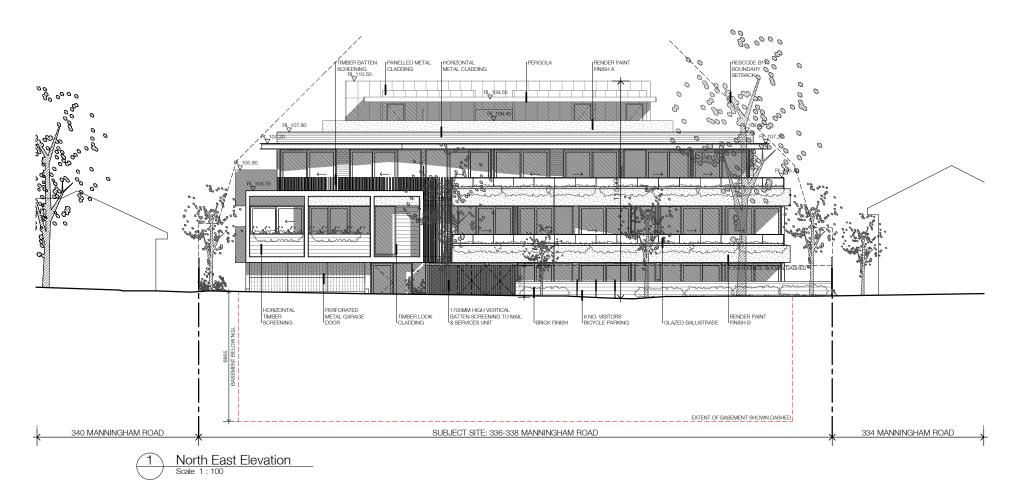
12.09.2016 15043/TP04B

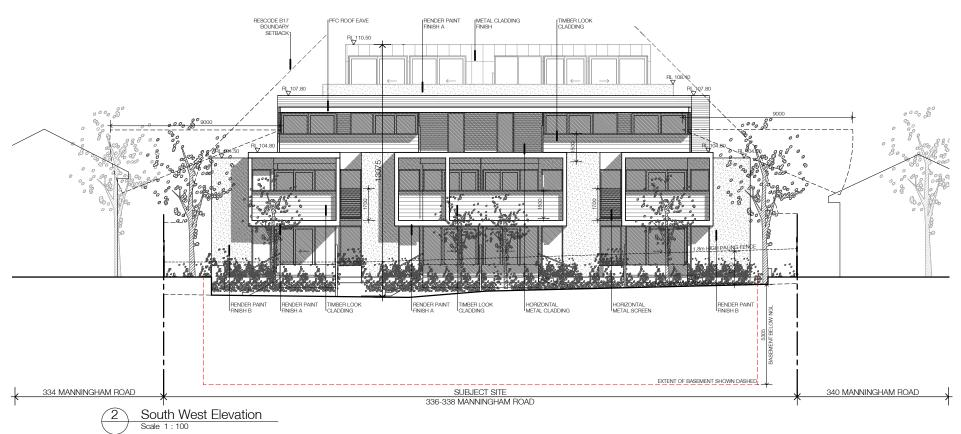














ClarkeHopkinsClarke

uckville Street Elevations
wood Victoria 3066
one (03) 9419 4345
titudio@chc.com.au

Elevations

Manningham

Manningham

Elevations

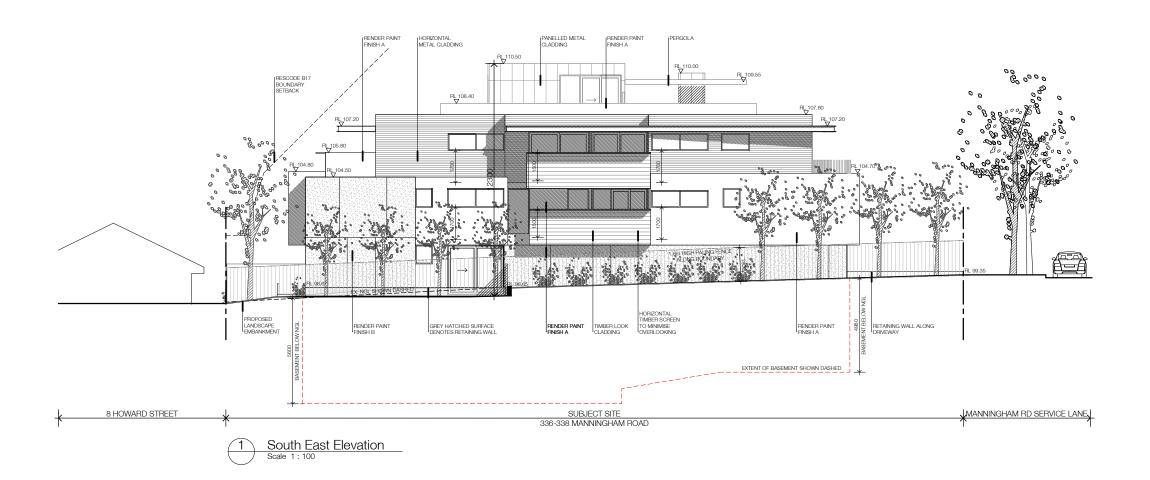
Manningham Rd Apartments

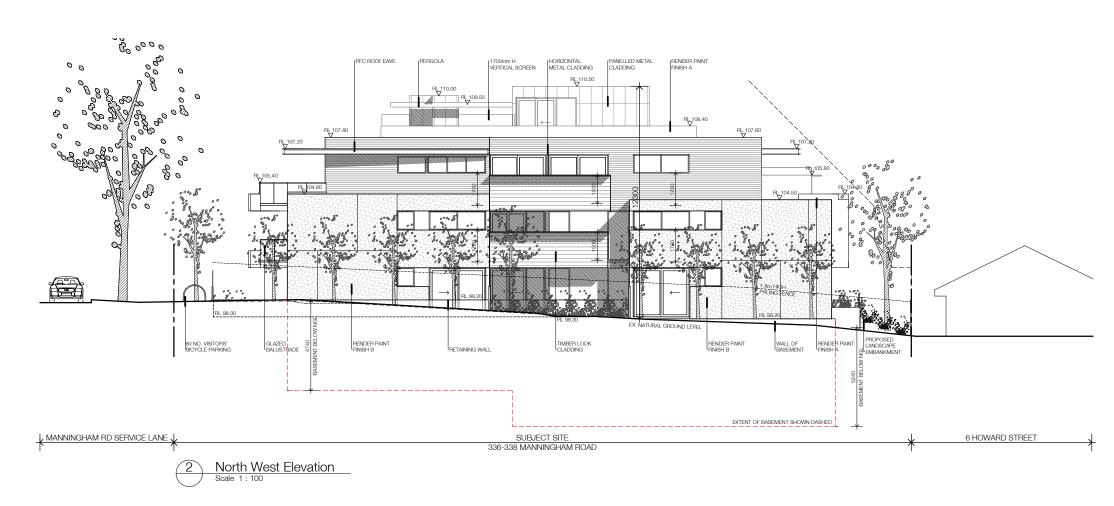
 Scale
 1:100 @ A1

 0
 5

 10

12.09.2016 15043/TP09A







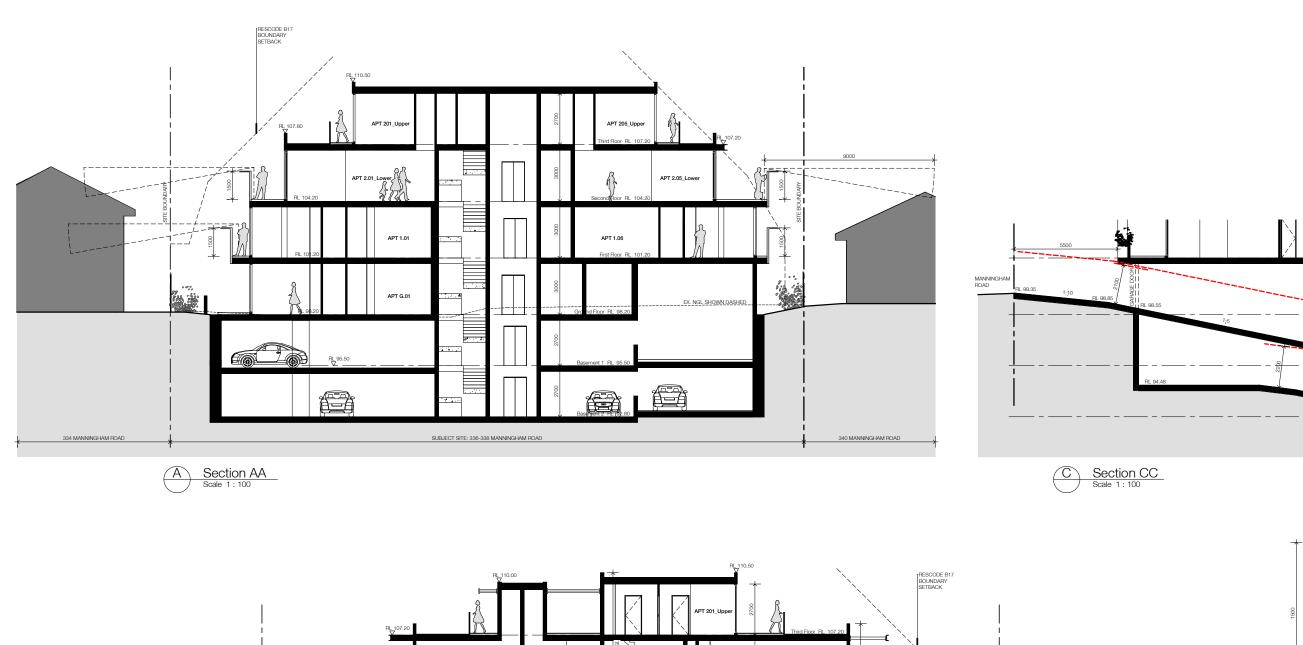
ClarkeHopkinsClarke

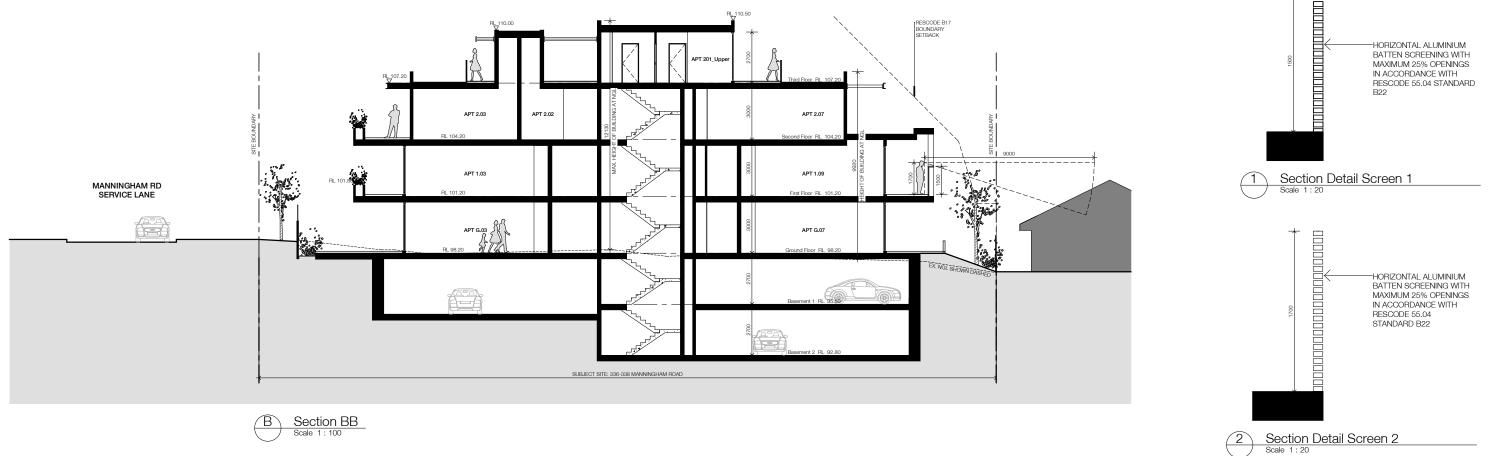
15 Sackville Street
ollingwood Victoria 3066
elephone (03) 9419 4340
acsimile (03) 9419 4345
mail studio@chc.com.au

Elevations

Manningham Rd Apartments

Scale 1:100@A1 0 \_\_\_\_\_\_5\_\_\_\_10 12.09.2016 15043/TP10A





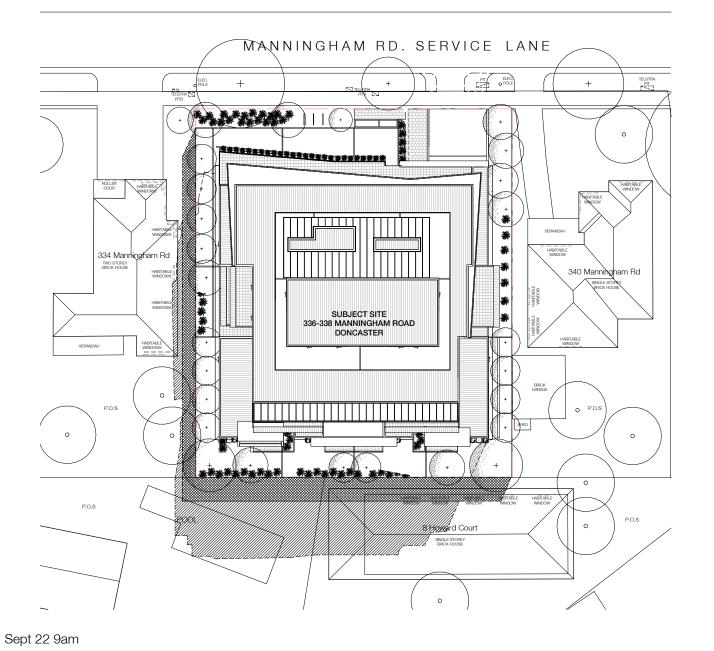


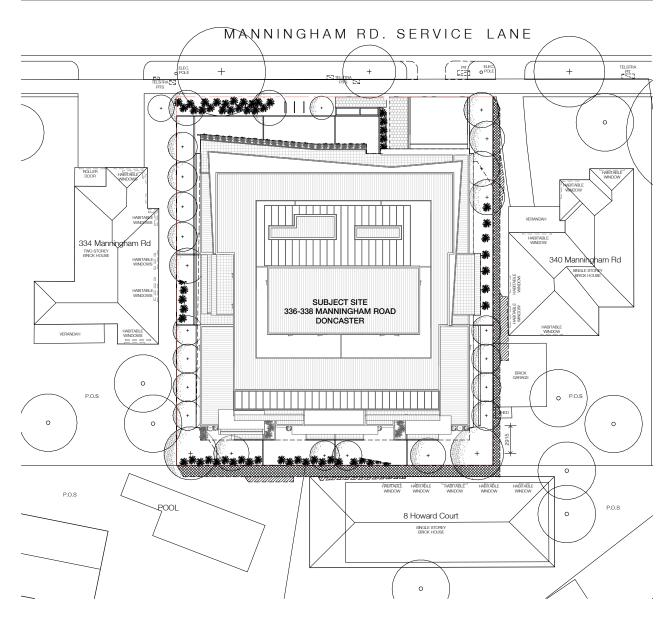
Manningham Rd Apartments

Scale As indicated @ A1

12.09.2016 15043/TP11A

-HORIZONTAL ALUMINIUM





Sept 22 12pm

#### Legend - Shadow



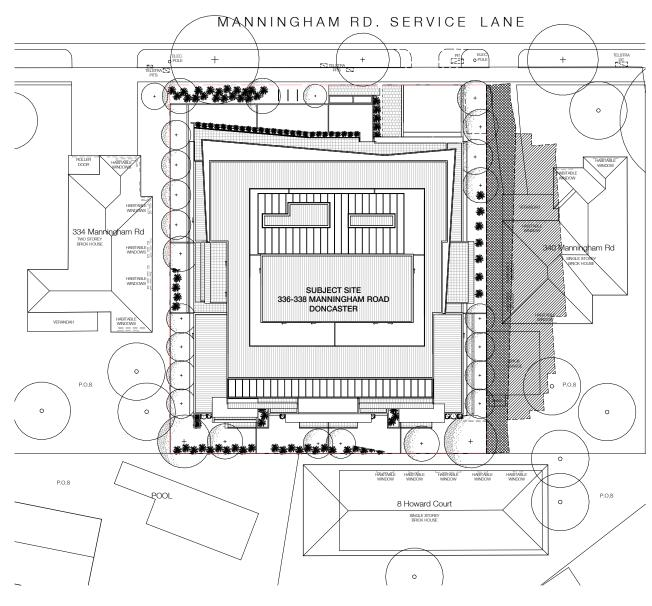
EXTENT OF SHADOWS ON NEIGHBOURING PROPERTIES CAST BY EXISTING STRUCTURES





Shadow Diagrams 01 Manningham Rd Apartments





Sept 22 3pm

## Legend - Shadow





# GROUND FLOOR PLAN MANNINGHAM ROAD (EMERGENCY LANE) Ψ Ψ Ψ V V V V V V V V V V V V V V V V V V Ψ Ψ Ψ V V V —Retaining wall -Visitor Bike Racks EmLS (2)-EmLS (1) Balcony Line above Basement Line shown red dashed

APT 4 APT 3 EmLS (1) APT 1 APT 7 APT 6 APT 8 APT 5 Raised planter  $\bigcirc$ 

DATE BY CLIENT REVISION This drawing must not be copied in whole or in part without the written consent of JOHN PATRICK Pty Ltd.

PLEASE NOTE The contractor must verify all dimensions on site before commencing any work or preparing any shop drawings. Do not scale off drawings.

**GOLDEN J INVESTMENT** PTY LTD PROJECT

PROPOSED DEVELOPMENT

336-338 MANNINGHAM ROAD, **DONCASTER** 

LANDSCAPE PLAN

SCALE DATE DRAWN CHECKED JOB NO DWG NO





JOHN PATRICK LANDSCAPE ARCHITECTS PTY LTD 324 Victoria Street, Richmond, VIC 3121 Z r +61 3 9429 4855 +61 3 9429 8211 admin@johnpatrick.com.au

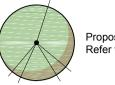
www.johnpatrick.com.au

## LEGEND



 $\infty$ ()

Proposed New Groundcovers Refer to Plant Schedule



Proposed New Trees Refer to Plant Schedule



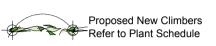
Reinstated/Repaired Naturestrip Refer to Specification



Proposed New Shrubs Refer to Plant Schedule



Proposed New Paving To Later Detail





Proposed New Raised Planter 500mm high for shrubs and groundcovers 900mm high for Trees Refer to typical detail

## **SPECIFICATIONS**

## Soil Preparation

Crushed rock, concrete spillage and any other material All weeds shall be thoroughly removed. All vegetative restrictive to plant growth (e.g. large rocks) shall be removed from the site of any planting beds and stump ground and all rubbish/vegetative spoil is to be removed from site

Existing top soil in planting areas is to be preserved so that it does not receive additional compaction from site not allow their re-establishment elsewhere. Any machinery and so that no rubble or building supplies are stored in these areas. No imported top soil is to be used within the root zones

of trees to be protected. Any preparation of existing soil

Care must be taken to ensure that all trees to be retained for planting within these areas is to be done by hand are not damaged during weed removal. This also implies only. Holes (e.g. as the result of plant removal) and that any herbicides used are suitable for use around the uneven soil levels may be patched using topsoil as specified below.

Any imported topsoil is to be free of weeds, rubble and

An approved drip irrigation system is to be supplied to all a medium texture (sandy loam) with a pH of 6.0-7.0. Top soil is to be laid over a prepared sub-base which has had any materials damaging to plant growth (e.g. rubble and large rocks) removed, spread to the appropriate depth and cultivated into the existing site soil to a minimum

depth of 150mm. Imported top soil is to be lightly and uniformly compacted in 150mm layers to a minimum depth of 100mm on lawn

areas and 300mm on excavated planting beds.

and quantities indicated on the Landscape Plan and Plant Schedule. Plants shall be thoroughly soaked All mulch is to be sloped towards plant stems but shall be through immersion in water prior to planting and if the kept back 100mm from the stems of all plants to prevent planting soil is very dry then the planting hole is also to collar rot. be filled with water and allowed to drain completely. All plants shall be appropriately hardened off in the Timber Edges nursery. Use plants with the following characteristics:

Planting holes for shrubs and groundcovers are to be of minimum size 75mm larger than the planting pot in all

form, consistent with the species or variety

Semi-advanced tree planting holes are to be the same depth as the rootball and 2-3 times its diameter, with the top of the rootball being at grade. A 75mm high berm is to be constructed at edge of root-ball to hold water. All plants are to be thoroughly

watered after planting and slow release fertiliser added

at the quantities specified by the manufacturer.

# Weed Removal

material, including roots and rhizomes of non-woody perennials and woody suckering weeds, is to be removed semi-advanced trees. All trees to be removed shall be or appropriately controlled using chemical means. The stumps of non-suckering woody perennials are to be stump ground. All vegetative material shall be appropriately disposed of off site in a manner which will chemical controls are to be used in accordance with manufacturer's instructions and standard occupational

health and safety procedures. vegetation to be retained.

other materials damaging to plant growth and is to be of garden beds. It is the responsibility of the contractor to ensure that all irrigation meets manufacturers specifications. The system is to be connected to mains supply and include a rain-shut off device.

Mulch is to be supplied to all garden beds and is to be an specified is to be installed beneath the mulch layer. organic type laid to a minimum depth of 75mm, consisting of fine dark coloured chipped or shredded pine bark or similar with 80% of particles in the size range 10 to 20mm in plan and 5mm in thickness. No particles are to exceed 30mm in plan. Mulch shall be free of Planting shall be carried out using accepted horticultural damaging matter such as soil, weeds and sticks and is to be re-seeded using an appropriate and matching turf practices with all plants conforming to the species, size to be stockpiled and thoroughly weathered prior to

Provide 75 x 25mm treated pine edges to all borders Large healthy root systems with no evidence of root curl between gravel mulch paths and garden beds using or pot bound restriction or damage, vigorous, well 75x25x300mm long treated pine stakes at 1200mm established, free from disease and pests and of good maximum centres. An additional stake is to be provided

Plant Establishment Period There shall be a 13 weeks Plant Establishment Period following the approval of Practical Completion by the is to be appropriately compacted. responsible authority. During this period the landscape contractor shall make good all defects in his/her scope of works. Maintenance and Establishment means the care and maintenance of the contract area by accepted horticultural practices, as well as rectifying any defects that become apparent in the work under normal use. This shall include, but shall not be limited to watering,

fertilising, weeding, pruning, pest and disease control,

#### cultivation, re-staking and replacement of any plants that fail with plants of the same species and size.

#### Raised planter construction is to include, but not necessarily be limited to, the supply and installation of agricultural drains, drainage cells at base, filter fabric, planting medium, mulch and irrigation. Planter boxes must be effectively tanked and lined with coreflute to

Drainage cells are to be provided at the base of the planter and are to be covered with a layer of filter fabric and a 100mm deep layer of Hydrocell Hardfoam RG30.Provide root anchor netting over Hardfoam layer if trees are to be planted. A drainage outlet is to be installed in the base of the planter with the floor of the

planter sloped towards it. Supply and spread evenly a soil mix comprising of 50% washed sand, 40% Hydrocell flakes, and 10% composed organic matter. Compact lightly and evenly in 150mm layers. Avoid differential subsidence and excess compaction and produce a finished surface that is graded evenly and ready for planting. Allow for 50mm layer of specified mulch to top of beds and a finished level 25-50mm below the planter rim. Drip irrigation as

## Repair/Restoration of damaged Nature-strips

Nature strips are to be restored to current grades with any depressions filled with topsoil to specifications above and lightly compacted in 150mm layers. Areas are then type and the area fenced off to allow the re-establishment of lawn. Re-seeded areas are to be well irrigated and the area supplied with a slow release fertiliser at the quantities recommended by the manufacturer.

Any areas of lawn which have failed to germinate (achieve an evenly green 95% covering of a consistent height) are to be re-seeded within one month of original

A gravel path is to be installed where shown comprising of a 50mm layer of gravel (Tuscan Toppings or similar) over a base course of 75mm deep gently compacted Fine Crushed Rock. Each layer, including the subgrade

# PLANT SCHEDULE

SYM	BOTANICAL NAME	COMMON NAME	D/E N/Ex*	HEIGHT X WIDTH AT MATURITY	MIN SUPPLY SIZE	QTY
TREES						
EmLS	Eucalyptus mannifera 'Little Spotty'	Dw arf Red Spotted Gum	E/N	7 x 5m	30cm/1.2mH	4
Ер	Eucalyptus polyanthemos	Red Box	E/N	7-15 x 5-12m	30cm/1.2mH	2
Er	Elaeocarpus reticulatus	Blueberry Ash	E/N	8 -10 x 3-5m	30cm/1.2mH	16
Hf	Hymenosporum flavum	Native Frangipani	E/N	6-10 x 4-6m	30cm/1.2mH <b>TOTAL</b>	4 <b>26</b>
SHRUBS						
Dvs	Dodonaea viscosa ssp. spatulata	Wedge-leaf Hop-bush	E/N	1-3 x 1-3m	140mm pot	
E	Eupomatia laurina	Copper Laurel	E/Ex	3 x 2m	140mm pot	
SaBC	Syzygium australe 'Bush Christmas'	Bush Christmas Lilly-pilly	E/N	2-3 x 1-2m	200mm pot <b>TOTAL</b>	DETAIL
GROUNDCO\	/ERS & GRASSES					Ä
Dc CB	Dianella caerulea 'Cassa Blue'	Cassa Blue Flax Lily	E/N	0.5 x 0.4m	140mm pot	
DtT	Dianella tasmanica 'Tasred'	Tasred Flax Lily	E/N	0.4 x 0.4m	140mm pot	2
LIT	Lomandra longifolia 'Tanika'	Tanika Mat-rush	E/N	0.50-0.6 x 0.65m	140mm pot	Щ
LmRP	Liriope muscari 'Royal Purple'	Royal Purple Lily-turf	E/Ex	0.45 x 0.45m	140mm pot TOTAL	LATER
CLIMBERS						2
Hv	Hardenbergia violacea	False Sarsaparilla/Purple Coral Pea	E/N	Climber/Scrambler	140mm pot	
Pp	Pandorea pandorana	Wonga Wonga Vine	E/N	Tw ining Climber	140mm pot TOTAL	
		*D/E = Deciduous/Evergreen	N/Ex = Nati	ve/Exotic		

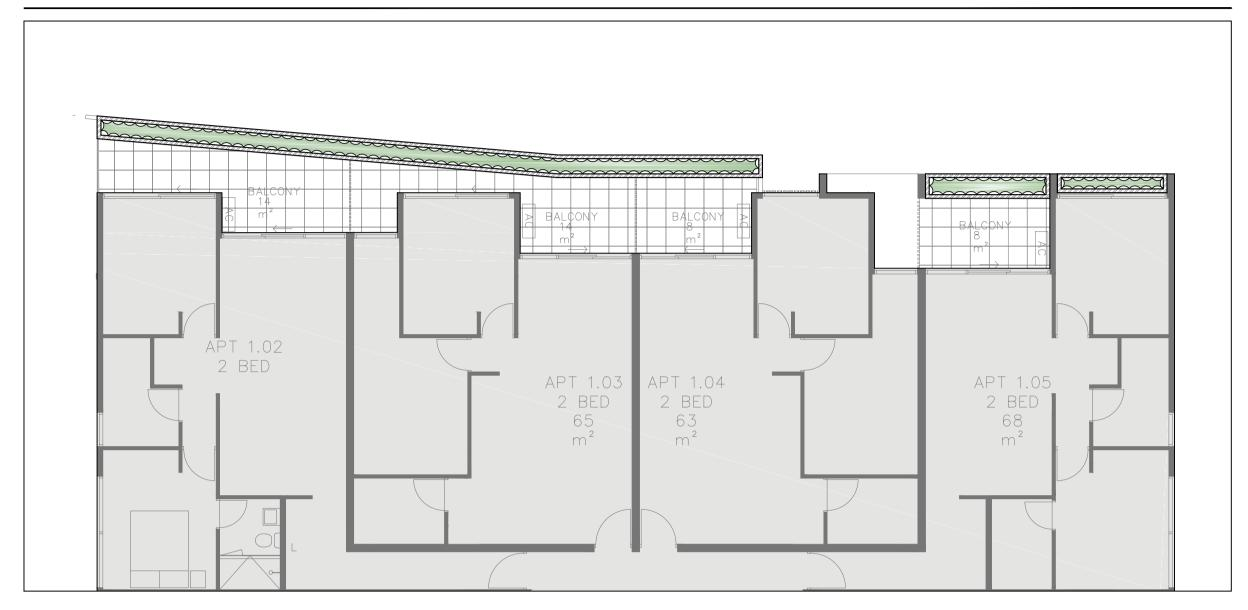
1:100@A1

CAD FILE 15-537-TP01

FOR TOWN PLANNING 1 OF 2

AUGUST 2016

## FIRST FLOOR PLAN



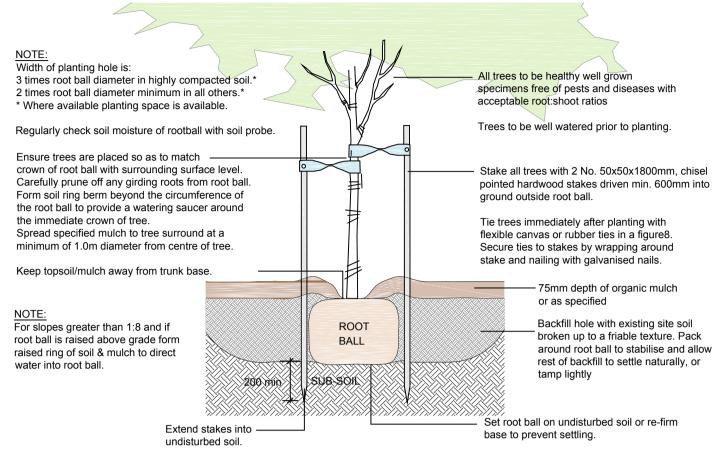
## LEGEND

Proposed New Groundcovers Refer to Plant Schedule	Proposed New Paving To Later Detail		Proposed New Raised Planter 500mm high for shrubs and groundcovers 900mm high for Trees Refer to typical detail
---	-------------------------------------	--	---

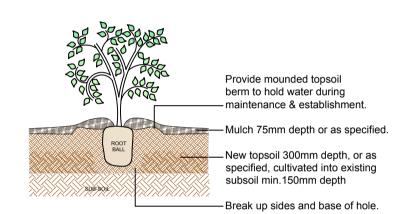
## PLANT SCHEDULE

SYM	BOTANICAL NAME	COMMONNAME	D/E N/Ex*	HEIGHT X WIDTH AT MATURITY	MIN SUPPLY SIZE	QTY
GROUNDCOVERS & GRASSES						
DtT	Dianella tasmanica 'Tasred'	Tasred Flax Lily	E/N	0.4 x 0.4m	140mm pot	<u>'</u>
LIT	Lomandra longifolia 'Tanika'	Tanika Mat-rush	E/N	0.50-0.6 x 0.65m	140mm pot	Detail
LmMW	Liriope muscari 'Monroe's White'	Monroe's White Lily-turf	E/Ex	0.4 x 0.4m	140mm pot	Later
RoP	Rosmarinus officinalis 'Prostratus'	Prostrate Rosemary	E/Ex	0.5 x 1.5m	140mm pot	P
					TOTAL	2
		*D/E = Deciduous/Evergreen	N/Ex = Native/Exotic			

## TYPICAL PLANTING DETAILS



TYPICAL TREE PLANTING DETAIL
Scale N.T.S.

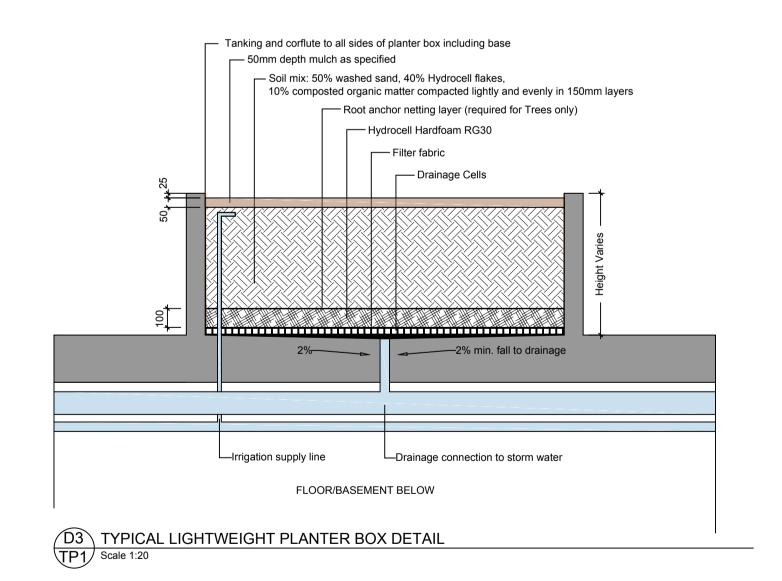


NOTE:

1. Dig hole twice as deep as root ball and allow at least 200mm around sides for backfilling with topsoil.

- 2. Apply fertiliser in base of hole, cover with topsoil (type & rate as per spec.). Avoid root contact.
- Place plant in centre of hole, backfill with specified topsoil, firming progressively.
- 4. Water well into saucer around crown of plant.
- 5. Stake larger shrubs where necessary using 50x50x1200mm hardwood stakes.

TYPICAL SHRUB PLANTING DETAIL
Scale N.T.S.



**COPYRIGHT**This drawing must not be copied in whole or in part without the written consent of JOHN PATRICK Pty Ltd.

PLEASE NOTE
The contractor must verify all dimensions on site before commencing any work or preparing any shop drawings.

Do not scale off drawings.

REVISION

GOLDEN J INVESTMENT PTY LTD

DATE BY CLIENT

PROJECT
PROPOSED DEVELOPMENT

336-338 MANNINGHAM ROAD, DONCASTER LANDSCAPE PLAN
FOR TOWN PLANNING
2 OF 2

SCALE 1:100@A1

DATE AUGUST 2016

DRAWN LR

CHECKED BB

JOB NO 15-537

DWG NO TP02

CAD FILE 15-537-TP01





JOHN PATRICK
LANDSCAPE ARCHITECTS PTY LTD
324 Victoria Street,
Richmond, VIC 3121
T +61 3 9429 4855
F +61 3 9429 8211
admin@johnpatrick.com.au
www.johnpatrick.com.au

#### 5. LEGISLATIVE REQUIREMENTS

#### 5.1 PLANNING AND ENVIRONMENT ACT 1987 (THE ACT)

The *Planning and Environment Act 1987* is the relevant legislation governing planning in Victoria. The Act identifies subordinate legislation in the form of Planning Schemes to guide future land use and development.

Section 60 of The *Planning and Environment Act*, requires the Responsible Authority to consider the following before deciding on an application:

- The relevant planning scheme;
- The objectives of planning in Victoria;
- All objections and other submissions which it has received;
- Any decision and comments of a referral authority which it has received; and
- Any significant effects which the responsible authority considers the use or development may have on the environment or which the responsible authority considers the environment may have on the use or development.

Section 61(4) of the Act makes specific reference to covenants. Under Section 61(4) of the *Planning & Environment Act 1987* the Responsible Authority must not issue a planning permit that would result in a breach of a registered restrictive covenant.

#### 5.2 MANNINGHAM PLANNING SCHEME

# Clauses of the Manningham Planning Scheme the Responsible Authority must consider:

- State Planning Policy Framework
- Local Planning Policy Framework
- Clause 32.07 Residential Growth Zone, Schedule 2
- Clause 43.02 Design and Development Overlay, Schedule 8
- Clause 52.06 Car Parking
- Clause 52.29 Land Adjacent to a Road Zone, Category 1, or a Public Acquisition Overlay for a Category 1 Road
- Clause 55 Two or more dwellings on a lot and Residential Buildings
- Clause 65 Decision Guidelines

#### Zone

#### Clause 32.07 Residential Growth Zone, Schedule 2

The purpose of the Residential Growth Zone is:

- To implement the State Planning Policy Framework and the Local Planning Policy Framework, including the Municipal Strategic Statement and local planning policies.
- To provide housing at increased densities in buildings up to and including four storey buildings.
- To encourage a diversity of housing types in locations offering good access to services and transport including activities areas.
- To encourage a scale of development that provides a transition between areas of more intensive use and development and areas of restricted housing growth.
- To allow educational, recreational, religious, community and a limited range of other non residential uses to serve local community needs in appropriate locations.

A Planning Permit is required to construct two or more dwellings on a lot within this zone.

An assessment for buildings and works for two or more dwellings is required under the provisions of Clause 55 of the Manningham Planning Scheme.

The purpose of Clause 55 is generally to provide well designed dwellings with considered regard to internal amenity, while at the same time, maintaining the amenity and character of the locality, with particular emphasis on the amenity of adjoining residents.

#### Overlay

#### Clause 43.02 Schedule 8 to the Design and Development Overlay

The design objectives are as follows:

- To increase residential densities and provide a range of housing types around activity centres and along main roads.
- To encourage development that is contemporary in design that includes an articulated built form and incorporates a range of visually interesting building materials and façade treatments.
- To support three storey, 'apartment style', developments within the Main Road subprecinct and in sub-precinct A, where the minimum land size can be achieved.
- To support two storey townhouse style dwellings with a higher yield within sub-precinct B and sub-precinct A, where the minimum land size cannot be achieved.
- To ensure new development is well articulated and upper storey elements are not unduly bulky or visually intrusive, taking into account the preferred neighbourhood character.
- To encourage spacing between developments to minimise a continuous building line when viewed from a street.
- To ensure the design and siting of dwellings have regard to the future development opportunities and future amenity of adjoining properties.
- To ensure developments of two or more storeys are sufficiently stepped down at the perimeter of the Main Road sub-precinct to provide an appropriate and attractive interface to sub-precinct A or B, or other adjoining zone.
- Higher developments on the perimeter of sub-precinct A must be designed so that the height and form are sufficiently stepped down, so that the scale and form complement the interface of sub-precinct B or other adjoining zone.
- To ensure overlooking into adjoining properties is minimised.
- To ensure the design of carports and garages complement the design of the building.
- To ensure the design of basement and undercroft car parks complement the design of the building, eliminates unsightly projections of basement walls above natural ground level and are sited to allow for effective screen planting.
- To create a boulevard effect along Doncaster Road and Manningham Road by planting trees within the front setback that are consistent with the street trees.
- To encourage landscaping around buildings to enhance separation between buildings and soften built form.

#### Permit Requirement

- A permit is required to construct or extend a front fence within 3 metres of a street, if the fence is associated with 2 or more dwellings on a lot or a residential building.
- A permit is not required to construct or extend one dwelling on a lot more than 500 square metres.

#### Building Height & Setbacks

- Any building or works must comply with the requirements set out in Table 1 and 2 of this Schedule.
- A permit cannot be granted to vary the condition regarding the minimum land size and configuration specified in Table 2 to this Schedule.

- A permit cannot be granted to vary the Maximum Building Height specified in Table 2 to this Schedule. This does not apply to:
  - The rebuilding of a lawful building or works which have been damaged or destroyed.
  - A building which exceeds the specified building height for which a valid building permit was in effect prior of the introduction of this provision.
- For the purposes of this Schedule, the Maximum Building Height does not include building services, lift over-runs and roof mounted equipment, including screening devices.
- For the purposes of this Schedule, balconies, terraces, and verandahs may encroach within the Street Setback by a maximum of 2.0m, but must not extend along the width of the building.

Table 1

Sub- Precinct	Maximum Building Height	Condition regarding minimum land size	Street Setback
DDO8-1 Main Road Sub- Precinct	11 metres provided the condition regarding minimum lot size is met. If the condition is not met, the maximum height is 9 metres, unless the slope of the natural ground level at any cross section wider than eight metres of the building is 2.5 degrees or more, in which case the maximum height must not exceed 10 metres.	1800 square metres must be all the same sub-precinct. Where the land comprises more than one lot, the lots must be consecutive lots which are side by side and have a shared frontage	<ul> <li>Minimum front street setback is the distance specified in Clause 54.03-1 or 6 metres, whichever is the lesser.</li> <li>Minimum side street setback is the distance specified in Clause 54.03-1.</li> <li>For two or more dwellings on a lot or a residential building:         <ul> <li>Minimum front street setback is the distance specified in Clause 55.03-1 or 6 metres, whichever is the lesser.</li> <li>Minimum side street setback is the distance specified in Clause 55.03-1.</li> </ul> </li> </ul>

A Planning Permit is required to construct a building or construct or carry out works under this overlay.

#### **State Planning Policy Framework**

The relevant sections of the state planning policy framework are as follows:

#### Clause 15.01-1 Urban design

The objective of this policy is:

• To create urban environments that are safe, functional and provide good quality environments with a sense of place and cultural identity.

#### Clause 15.01-2 Urban design principles

The objective of this policy is:

• To achieve architectural and urban design outcomes that contribute positively to local urban character and enhance the public realm while minimising detrimental impact on neighbouring properties.

#### Clause 15.01-4 Design for safety

The objective of this policy is:

• To improve community safety and encourage neighbourhood design that makes people feel safe.

#### Policy guidelines

Planning must consider as relevant:

 Safer Design Guidelines for Victoria (Crime Prevention Victoria and Department of Sustainability and Environment, 2005).

#### Clause 15.01-5 Cultural identity and neighbourhood character

The objective of this policy is:

To recognise and protect cultural identity, neighbourhood character and sense of place.

#### Clause 15.02-1 Energy and resource efficiency

The objective of this policy is:

• To encourage land use and development that is consistent with the efficient use of energy and the minimisation of greenhouse gas emissions.

#### Clause 16.01-1 Integrated housing

The objective of this policy is:

• To promote a housing market that meets community needs.

## Clause 16.01-2 Location of residential development

The objective of this policy is:

 To locate new housing in or close to activity centres and employment corridors and at other strategic redevelopment sites that offer good access to services and transport.

#### Clause 16.01-4 Housing diversity

The objective of this policy is:

• To provide for a range of housing types to meet increasingly diverse needs.

#### Clause 16.01-5 Housing affordability

The objective of this policy is:

To deliver more affordable housing closer to jobs, transport and services.

### **Local Planning Policy Framework (LPPF)**

#### **Municipal Strategic Statement**

Clause 21.03 Key Influences

This clause identifies that future housing need and residential amenity are critical land-use issues that will challenge Manningham's future growth and sustainable development. The MSS acknowledges that there is a general trend towards smaller household size as a result of an aging population and smaller family structure which will lead to an imbalance between the housing needs of the population and the actual housing stock that is available.

This increasing pressure for re-development raises issues about how these changes affect the character and amenity of our local neighbourhoods. In meeting future housing needs, the challenge is to provide for residential re-development in appropriate locations, to reduce pressure for development in more sensitive areas, and in a manner that respects the residential character and amenity valued by existing residents.

#### Clause 21.05 Residential

This policy outlines the division of Manningham into four Residential Character Precincts. The precincts seek to channel increased housing densities around activity centres and main roads where facilities and services are available. In areas which are removed from these facilities a lower intensity of development is encouraged. A low residential density is also encouraged in areas that have identified environmental or landscape features.

# The site is within "Precinct 2 – Residential Areas Surrounding Activity Centres and Along Main Roads".

A substantial level of change is anticipated in Precinct 2. Whilst this area will be a focus for higher density developments, there are three sub-precincts which each stipulate different height, scale and built form outcomes to provide a transition between each sub-precinct and adjoining properties, primarily in Precinct 1 – Residential Areas Removed from Activity Centres and Main Roads.

The three sub-precincts within Precinct 2 consist of:

Sub-precinct – Main Road (DDO8-1) is an area where three storey (11 metres) 'apartment style' developments are encouraged on land with a minimum area of 1,800m². Where the land comprises more than one lot, the lots must be consecutive lots which are side by side and have a shared frontage. The area of 1,800m² must all be in the same sub-precinct. All development in the Main Road sub-precinct should have a maximum site coverage of 60 percent.

Higher developments on the perimeter of the Main Road sub-precinct should be designed so that the height and form are sufficiently stepped down, so that the scale and form complement the interface of sub-precinct A or B, or other adjoining zone.

Sub-precinct A (DDO8-2) is an area where two storey units (9 metres) and three storey (11 metres) 'apartment style' developments are encouraged. Three storey, contemporary developments should only occur on land with a minimum area of 1800m². Where the land comprises more than one lot, the lots must be consecutive lots which are side by side and have a shared frontage. The area of 1800m² must all be in the same sub-precinct. In this sub-precinct, if a lot has an area less than 1800m², a townhouse style development proposal only will be considered, but development should be a maximum of two storeys. All development in Sub-precinct A should have a maximum site coverage of 60 percent.

Higher developments on the perimeter of sub-precinct A should be designed so that the height and form are sufficiently stepped down, so that the scale and form complement the interface of sub-precinct B, or other adjoining zone.

Sub-precinct B (DDO8-3) is an area where single storey and two storey dwellings only will be considered and development should have a maximum site coverage of 60 percent. There is no minimum land area for such developments.

The site is located within **Sub-Precinct – Main Road**.

Development in Precinct 2 should:

- Provide for contemporary architecture
- Achieve high design standards

- Provide visual interest and make a positive contribution to the streetscape
- Provide a graduated building line from side and rear boundaries
- Minimise adverse amenity impacts on adjoining properties
- Use varied and durable building materials
- Incorporate a landscape treatment that enhances the overall appearance of the development.
- Integrate car parking requirements into the design of buildings and landform.

#### Clause 21.05-2 Housing

The relevant objectives of this policy are:

- To accommodate Manningham's projected population growth through urban consolidation, in infill developments and Key Redevelopment Sites.
- To ensure that housing choice, quality and diversity will be increased to better meet the needs of the local community and reflect demographic changes.
- To ensure that higher density housing is located close to activity centres and along main roads in accordance with relevant strategies.
- To promote affordable and accessible housing to enable residents with changing needs to stay within their local neighbourhood or the municipality.
- To encourage development of key Redevelopment Sites to support a diverse residential community that offers a range of dwelling densities and lifestyle opportunities.
- To encourage high quality and integrated environmentally sustainable development.

#### The strategies to achieve these objectives include:

- Ensure that the provision of housing stock responds to the needs of the municipality's population.
- Promote the consolidation of lots to provide for a diversity of housing types and design options.
- Ensure higher density residential development occurs around the prescribed activity centres and along main roads identified as Precinct 2 on the Residential Framework Plan 1 and Map 1 to this clause.
- Encourage development to be designed to respond to the needs of people with limited mobility, which may for example, incorporate lifts into three storey developments.

#### Clause 21.05-4 Built form and neighbourhood character

The objective of this policy is:

• To ensure that residential development enhances the existing or preferred neighbourhood character of the residential character precincts as shown on Map 1 to this Clause.

#### The strategies to achieve this objective include:

- Require residential development to be designed and landscaped to make a positive contribution to the streetscape and the character of the local area.
- Ensure that where development is constructed on steeply sloping sites that any development is encouraged to adopt suitable architectural techniques that minimise earthworks and building bulk.
- Ensure that development is designed to provide a high level of internal amenity for residents.
- Require residential development to include stepped heights, articulation and sufficient setbacks to avoid detrimental impacts to the area's character and amenity.

#### **Local Planning Policy**

Clause 22.08 Safety through urban design

This policy applies to all land in Manningham. It endeavours to provide and maintain a safer physical environment for those who live in, work in or visit the City of Manningham. The policy seeks attractive, vibrant and walkable public spaces where crime, graffiti and vandalism in minimised.

#### Clause 22.09 Access for disabled people

This policy also applies to all land in Manningham. It seeks to ensure that people with a disability have the same level of access to buildings, services and facilities as any other person. The policy requires the needs of people with a disability to be taken into account in the design of all proposed developments.

#### **Particular Provisions**

### Clause 52.06 Car Parking

Pursuant to Clause 52.06-5, car parking is required to be provided at the following rate:

- 1 space for 1 and 2 bedroom dwellings.
- 2 spaces for 3 or more bedroom dwellings.
- 1 visitor space to every 5 dwellings for developments of 5 or more dwellings.

Clause 52.06-8 outlines various design standards for parking areas that should be achieved.

# Clause 52.29 Land Adjacent to a Road Zone, Category 1, or a Public Acquisition Overlay for a Category 1 Road

The purpose of this clause is:

- To ensure appropriate access to identified roads.
- To ensure appropriate subdivision of land adjacent to identified roads.

A permit is required to create or alter access to a road in a Road Zone, Category 1. A permit is required to create or alter access to land in a Public Acquisition Overlay if the purpose of acquisition is for a Category 1 road.

#### Clause 52.34 Bicycle Facilities

Pursuant to Clause 52.34-3, the following number of bicycle spaces are required in development of four or more storeys:

- 1 space for every 5 dwellings for residents.
- 1 space for every 10 dwellings for visitors.

#### Clause 55 Two more dwellings on a lot and residential buildings

The development of two or more dwellings on a lot must meet the requirements of this clause. An assessment against this clause is provided in the report.

#### **General Provisions**

#### Clause 65 Decision Guidelines

This clause outlines that before deciding on an application, the responsible authority must consider, as appropriate:

- The State Planning Policy Framework and the Local Planning Policy Framework, including the Municipal Strategic Statement and local planning policies.
- The purpose of the zone, overlay or other provision.
- The orderly planning of the area.
- The effect on the amenity of the area.